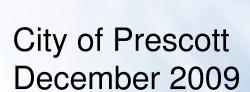
## Assured Water Supply Portfolio Summary





## Terminology

#### **Groundwater Allowance**

Groundwater amount allocated by Arizona Department of Water Resources (ADWR) to the City's portfolio

### Effluent Storage and Recovery

Average amount of recharged effluent credits available for allocation by the City to new development



#### **Effluent Direct Use**

Average amount of effluent credits available for direct use as irrigation and construction water

LTSC - Long Term Storage Credits

### Surface Water

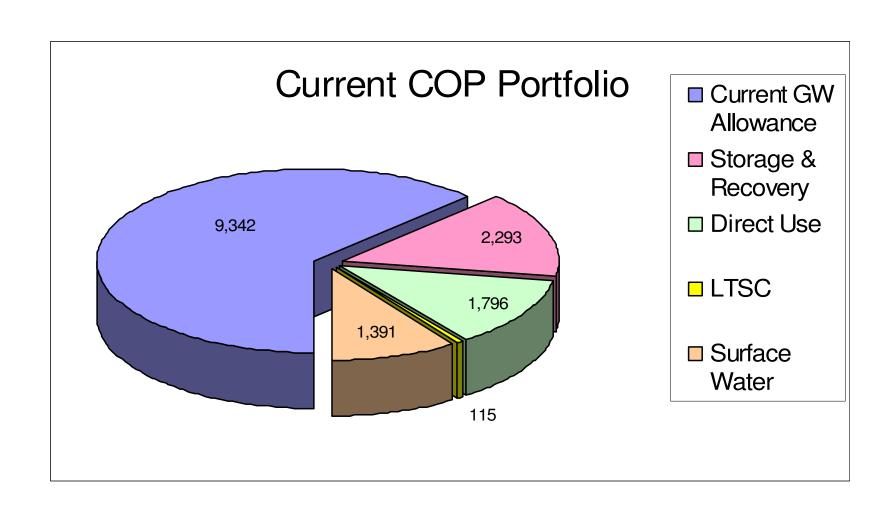
Average amount of water recharged annually from Watson and Willow Lakes

## 2005 Decision & Order

Groundwater (GW) Allowance	Acre-Feet (AF)
Max GW Allowance	11,200
Current GW Allowance	9,342
Alternate Water	
Effluent Storage & Recovery	2,293
Effluent Direct Use	1,796
LTSC	115
Surface Water	1,391
Maximum Portfolio per ADWR1	16,795
Current Portfolio	14,937

<sup>&</sup>lt;sup>1</sup>Quantity Reflects Max GW Allowance

#### 2005 Decision & Order

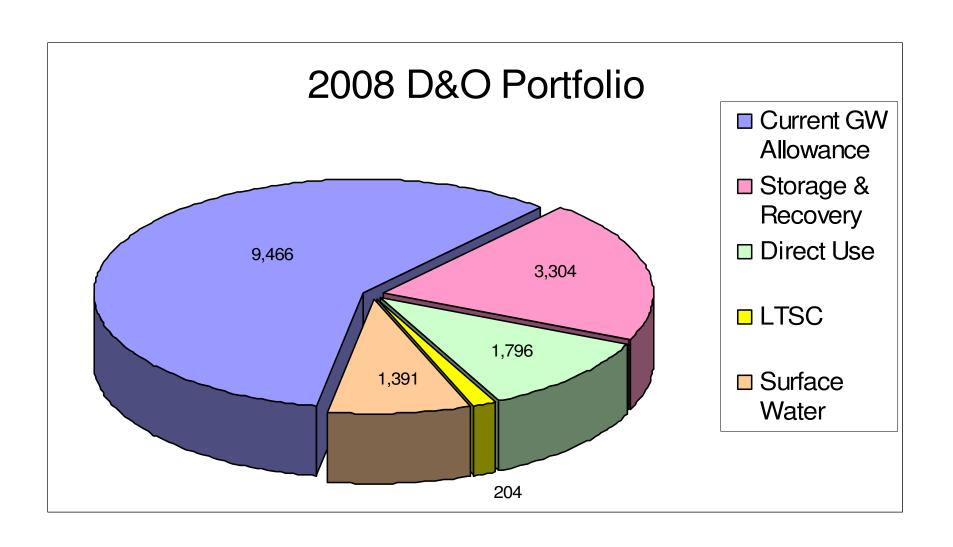


## 2008 Decision & Order (Pending)

Groundwater (GW) Allowance Acre-F	eet (AF)
Max GW Allowance	11,200
Current GW Allowance	9,466
Alternate Water	
Effluent Storage & Recovery	3,304
Effluent Direct Use	1,796
LTSC	204
Surface Water	1,391
Maximum Portfolio per ADWR1	17,895
Projected Portfolio (When D&O Effective)	16,161

<sup>&</sup>lt;sup>1</sup>Quantity reflects Max GW Allowance

#### 2008 Decision & Order




## Demand - Two Types

#### **Current Demand**

Amount of water Prescott is currently serving to customers through actual pumping, regardless of what types of water in portfolio are used (average of last nine years)

#### **Committed Demand**

Amount of water Prescott is obligated to serve (higher than current demand)



## Current & Committed Demand Groundwater



Current Demand (2000-2008 average) 8,260
Pre-1998 Unbuilt Final Plats 1,206

AF

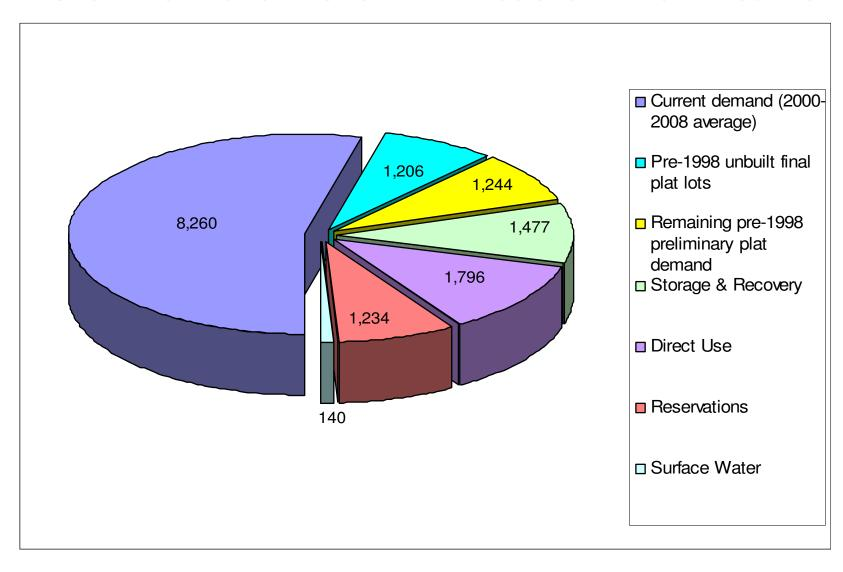
Pre-1998 Preliminary Plats <u>1,244</u>

Total Current & Committed 10,710
Groundwater Demand

## Current & Committed Demand Alternate Water

<u>Effluent</u>		<u>AF</u>
Storage & Recovery		1,477
Direct Use		1,796
Reservations		1,234
CVID Agreement	505	
Other Agreements	57	
Unwatered Vacant	Residential 672	
Total Effluent Demand		4,507
<u>LTSC</u>	The second secon	0
Surface Water		140
<b>Total Current &amp; Commit</b>	tted Alternate Demand	4,647
	6	

## **Current & Committed Demand**



## Alternate Water in the City's Portfolio Available for Allocation

	<u>AF</u>
2005 D&O Portfolio	5,595
Current & Committed Demand	4,647
Reservations Forward Granite Dells Estates (Balance) First Increment Deep Well Ranches Total Reservations Forward	33 <u>450</u> 483
Quantity Remaining from 2005 D&O	
Unallocated 2006-10 Water Management Budget Other Amount Available in 2005 D&O	330 <u>135</u> 465

# Alternate Water Projected to be Available for Allocation (2008 D&O)

	AF
2008 D&O Portfolio	6,695
Current & Committed Demand	4,647
Reservations Forward Granite Dells Estates (Balance) First & Second Increments Deep Well Ranches Total Reservations Forward	33 <u>950</u> 983
Unallocated 2006-10 Water Management Budget Other Amount Available in 2008 D&O	330 <u>735</u> 1,065

#### **Conservation Reduction**

Water Pumped	<u>AF</u>
2002	8,214
2007	8,396
2009 (projected)	7,027



#### **Reduction**

- 14% reduction since 2002
- 16% reduction since 2007 (year highest quantity pumped)

#### Additional Conservation Indicators

#### 2002-2008

Usage per residential unit	-21%
Number of residential units	+15%

#### 2003-2009

<del></del>	
Single-family water customers	
averaging > 20,000 gallons per month	-74%
Single-family water customers	
averaging < 3,000 gallons per month	+76%



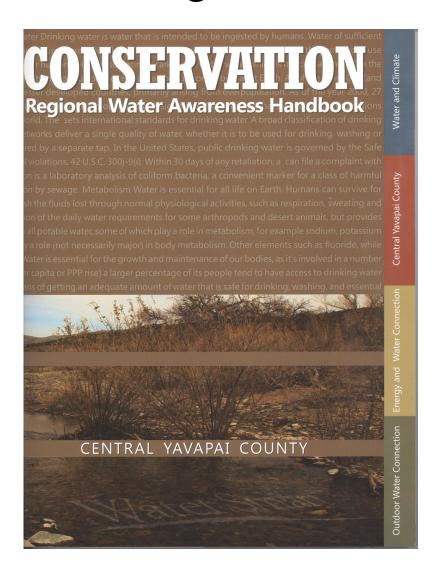
#### **Conservation Incentives**

(Program revised 2006/updated 2009)

Number of incentives processed 1,800 Estimated cumulative savings to date 226 AF Cost of incentives to date \$310,239 Cost per acre-foot (\$/AF) \$1,375



## Regional Conservation Initiatives



## Regional Water Awareness Handbook

- Created by Prescott's Water Conservation Coordinator
- Funded through U.S. Bureau of Reclamation grant
- Available to the public through UVRWPC members

## Regional WaterSmart Campaign

- WaterSmart cards revised for a more regional impact
- Distributed through UVRWPC members in 31 locations
- Partnership with local landscape industry and others to develop



## Upcoming Policy Items to Address

- Formulation of Long-Term Water Management Policy
- Effects of conservation (revenue reduction) on funding available for infrastructure capital projects
- Prohibition of new wells on properties inside City for which City water service is available

