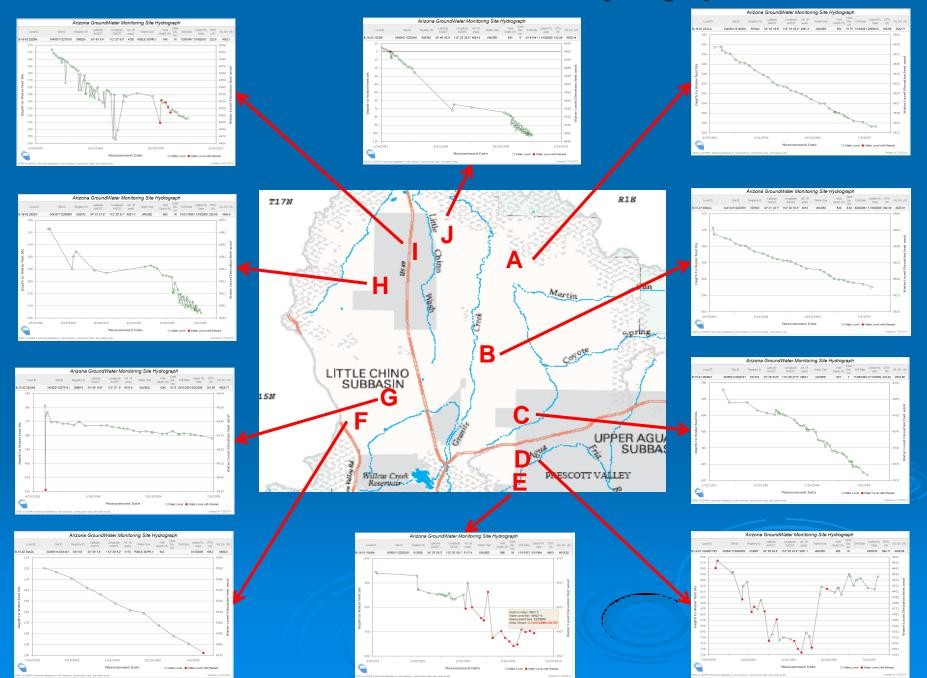
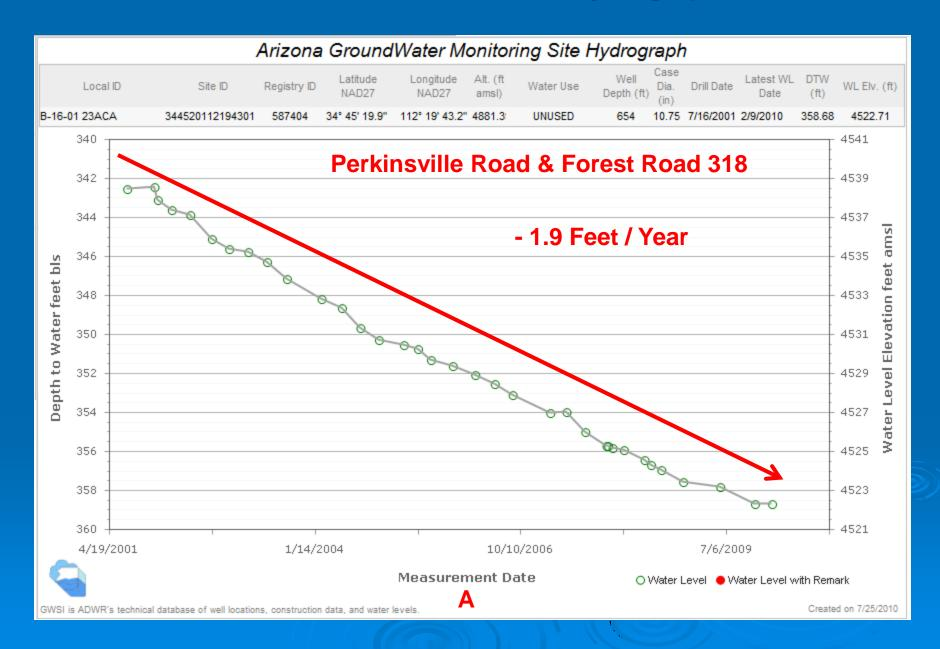
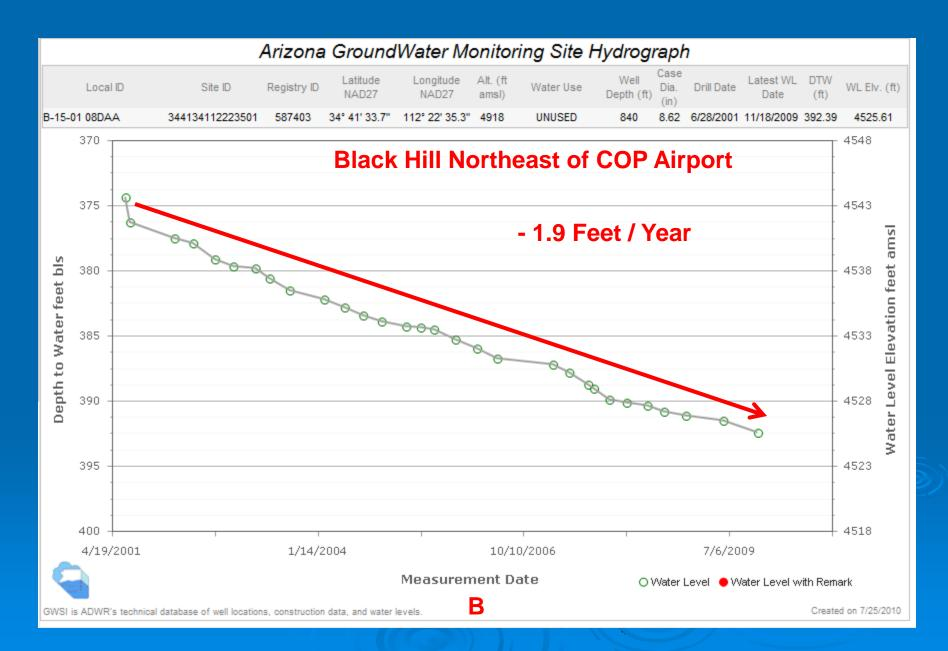
Prescott AMA Groundwater Hydrographs



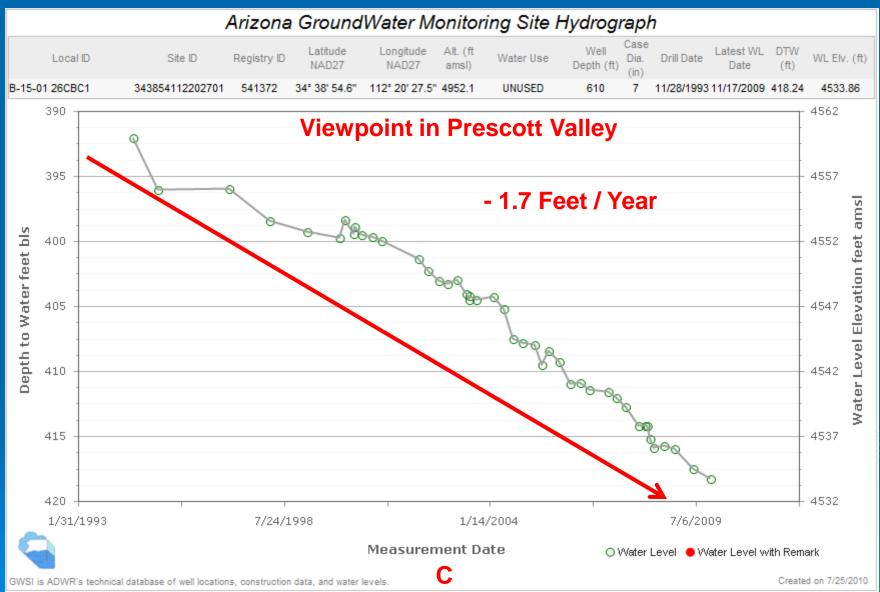
Prescott AMA Groundwater Hydrographs - A



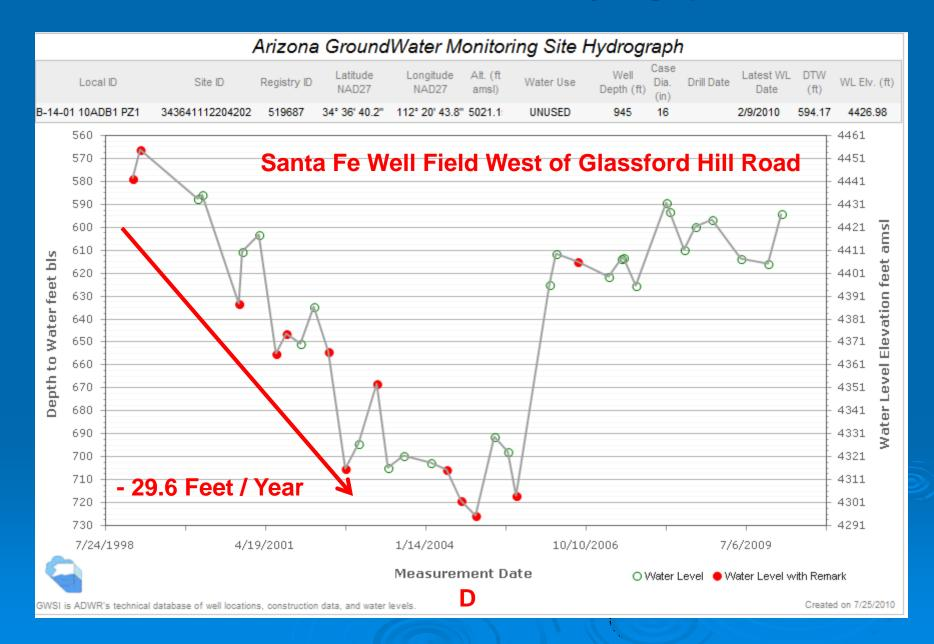
Prescott AMA Groundwater Hydrographs - B



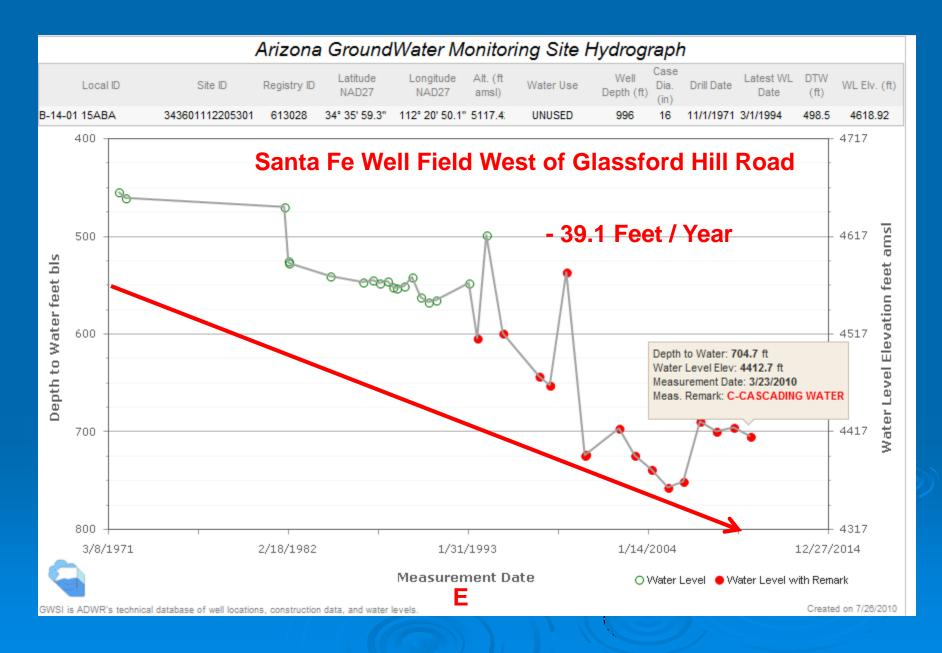
Prescott AMA Groundwater Hydrographs - C



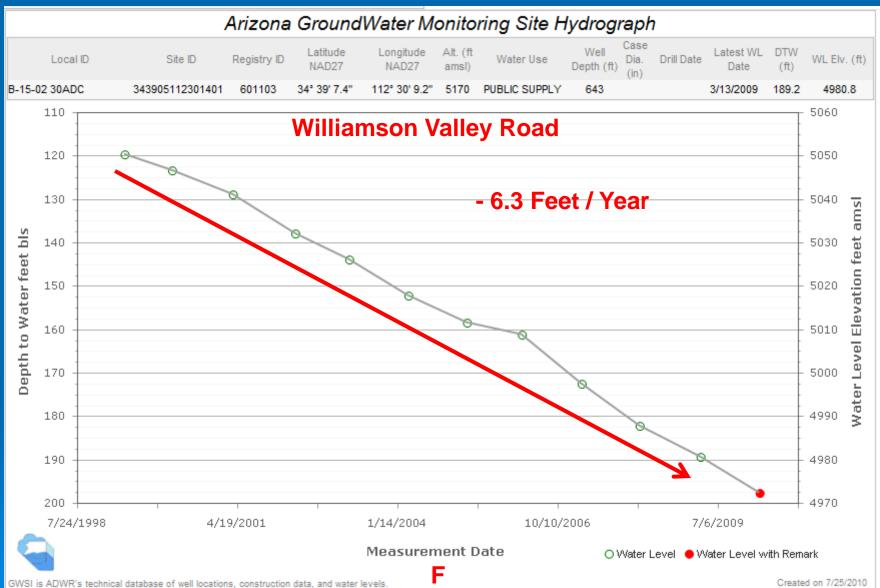
Prescott AMA Groundwater Hydrographs - D



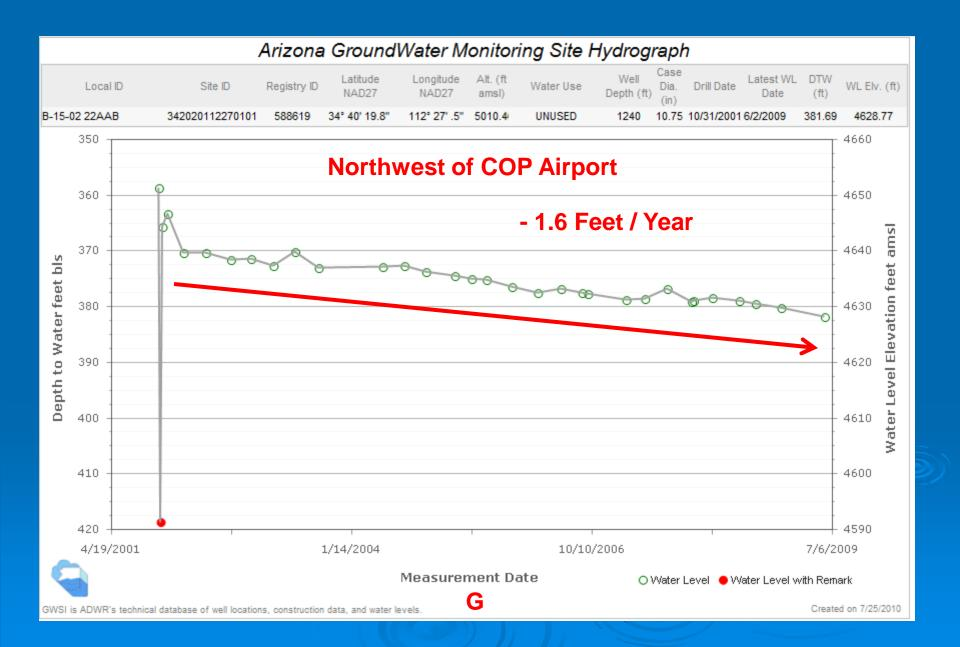
Prescott AMA Groundwater Hydrographs - E



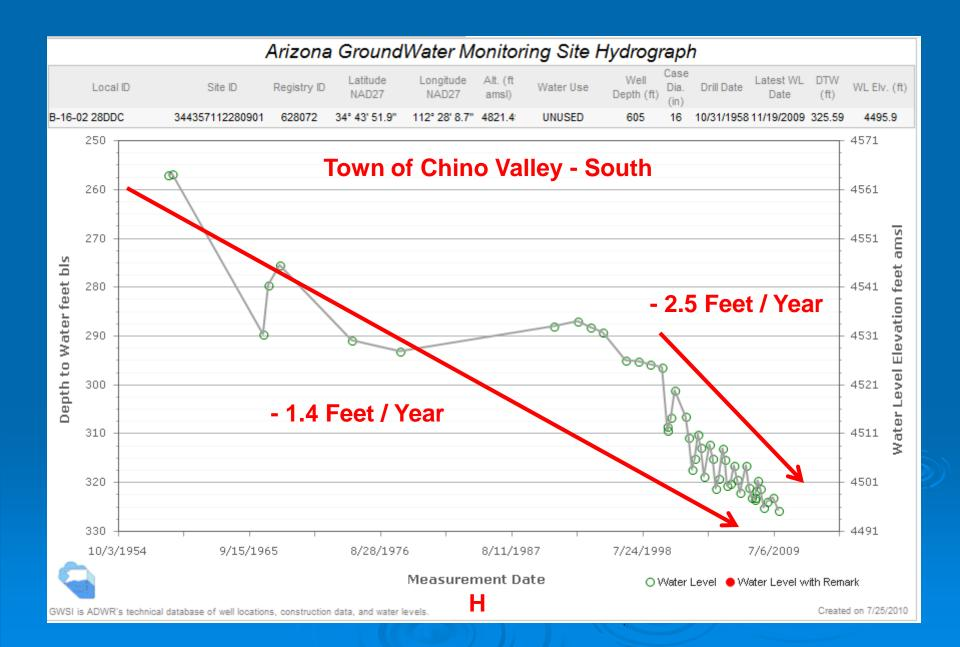
Prescott AMA Groundwater Hydrographs - F



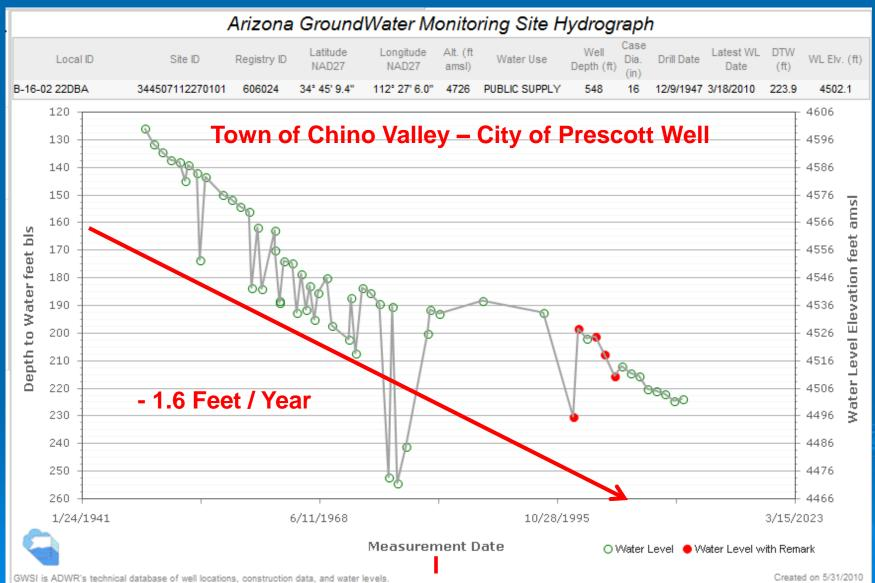
Prescott AMA Groundwater Hydrographs - G



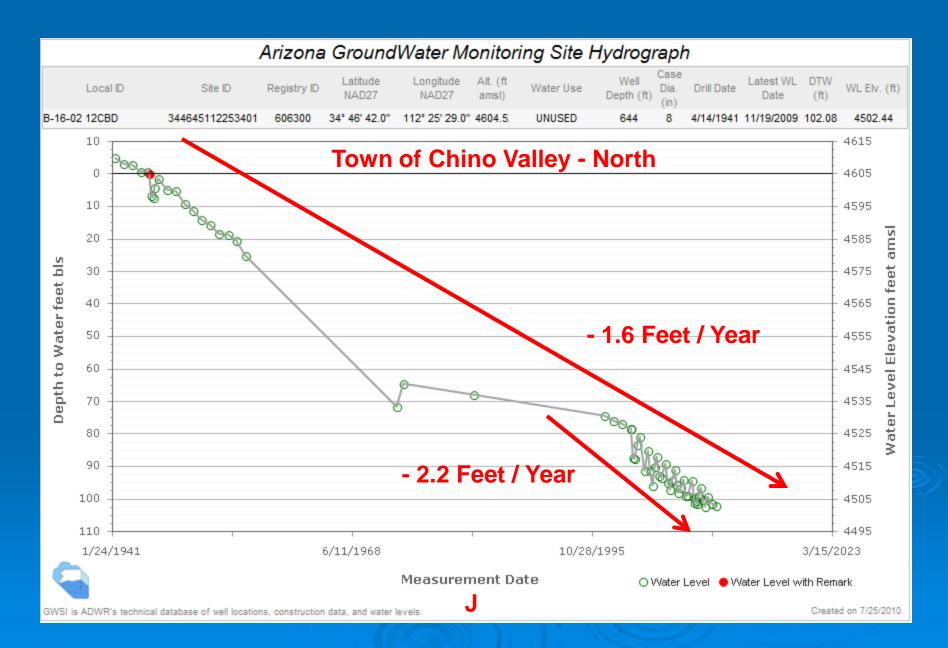
Prescott AMA Groundwater Hydrographs - H



Prescott AMA Groundwater Hydrographs - I



Prescott AMA Groundwater Hydrographs - J



ADWR Monitoring Well Hydrographs

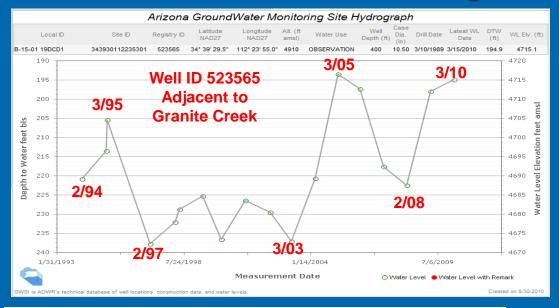


Well No. 55-608242 - Near Hwy 89 & Road 5 North-Irrigation and Stock Well at Bond Ranch Near Del Rio Springs



Well No. 55-587404 - Located 0.8 Miles SE of Perkinsville Rd & FR 318 - Owned by ADWR

Groundwater Recharge in Granite Creek



USGS 09503000 GRANITE CREEK NEAR PRESCOTT, AZ 1000 3/95 1/05 1/10 2,030 cfs second 800 Рег feet 1/08 600 3/03 cubic 400 Discharge, 200 2/97 DAILY 0 1994 1996 1998 2000 2002 2004 2006 2008 2010 — Daily mean discharge Period of approved data Estimated daily mean discharge —— Period of provisional data

Granite Creek Image © © 2008 E @ 2008 Natio Image ©

Streami

3"W elev 4891 ft